



Planning, Environment & Economy, Flintshire County Council, County Hall, Mold, Flintshire, CH7 6NF.

Chief Officer: Mr Andrew Farrow

Legend



Planning Application Site



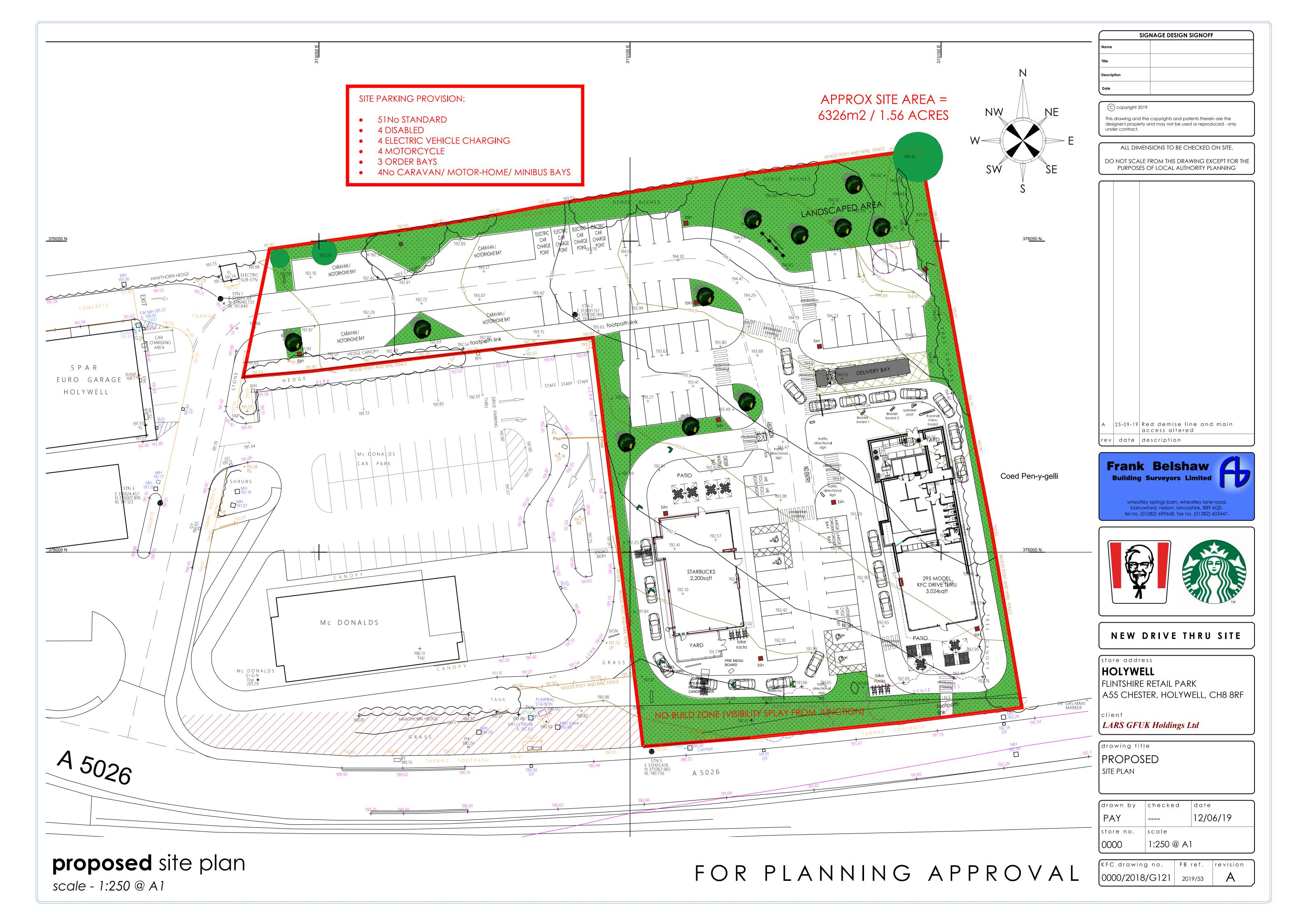
Adopted Flintshire Unitary Development Plan Settlement Boundary This plan is based on Ordnance Survey Material with the permission of the Controller of Her Majesty's Stationery Office. © Crown Copyright. Unauthorised reproduction infringes Crown Copyright and may lead to prosecution or civil proceedings. Licence number: 100023386.
Flintshire County Council, 2020.

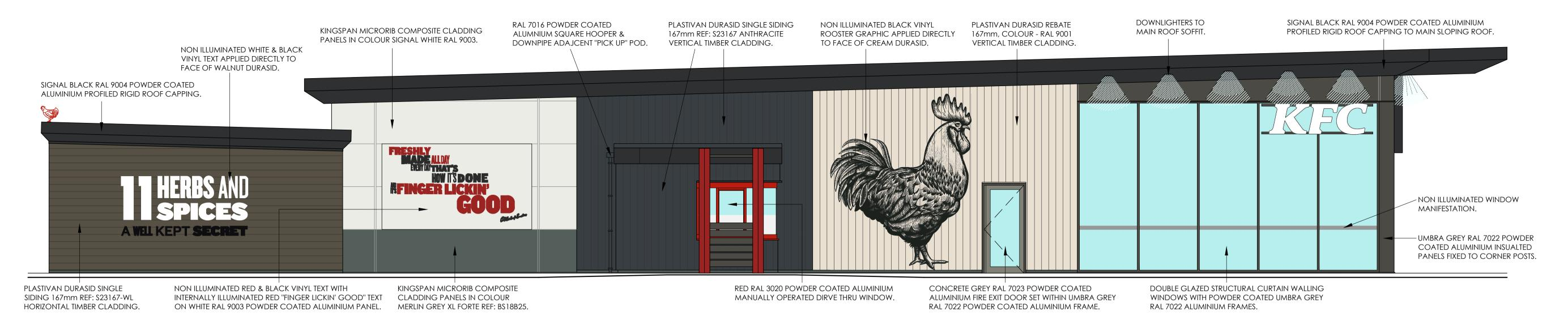
Map Scale 1:1250

OS Map ref

SJ 1376

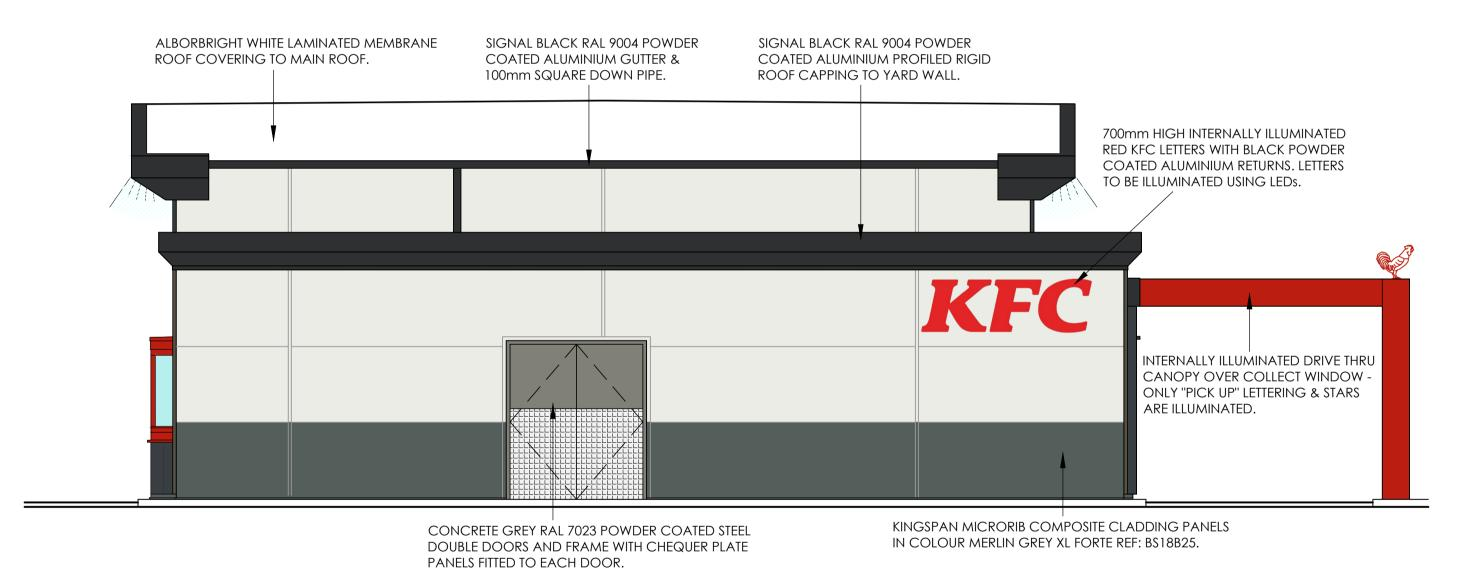
Planning Application **60475**





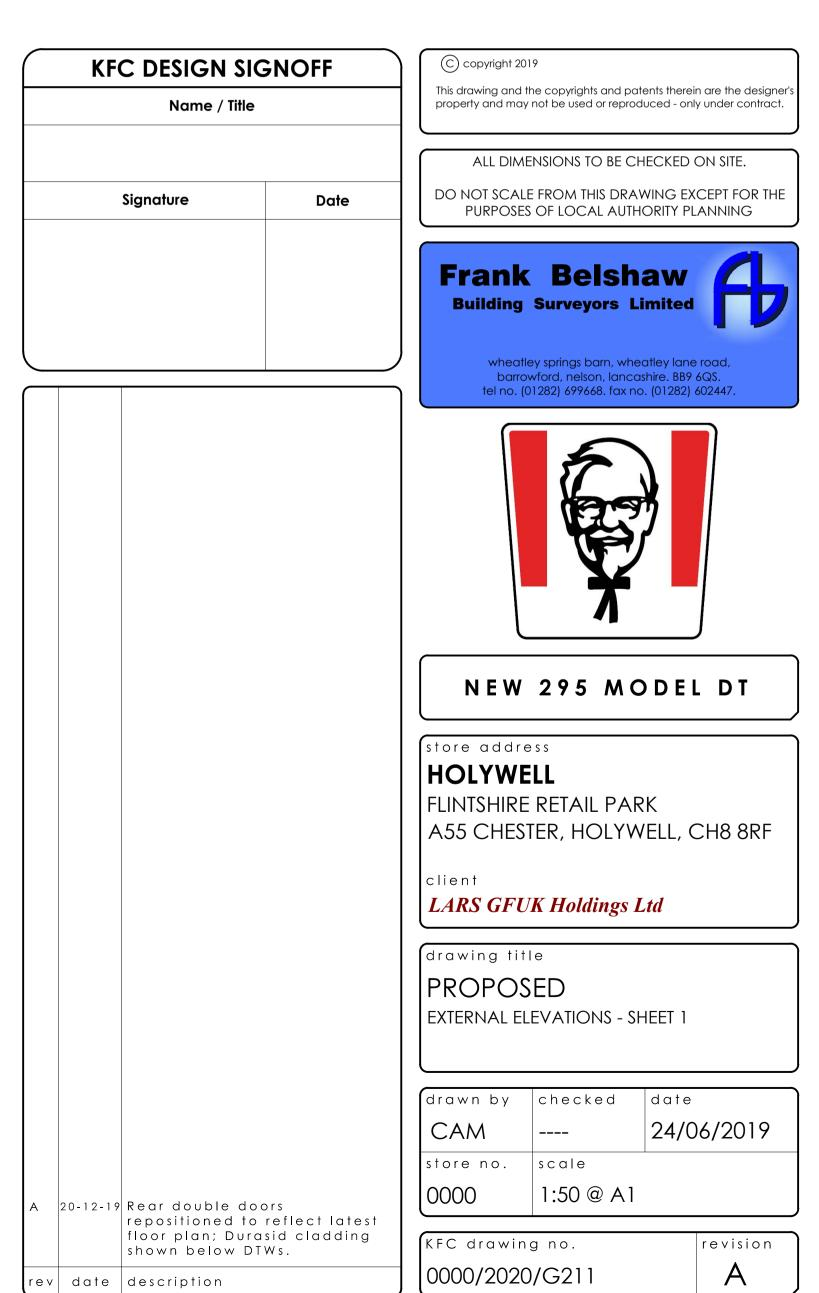
proposed side "pick up window" elevation

scale - 1:50 @ A1 / 1:100 @ A3

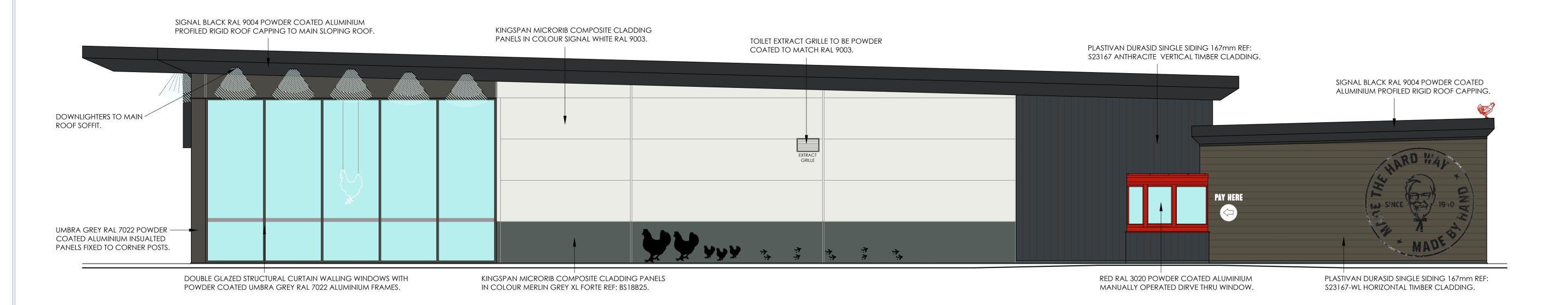


proposed rear elevation

scale - 1:50 @ A1 / 1:100 @ A3



FOR PLANNING APPROVAL



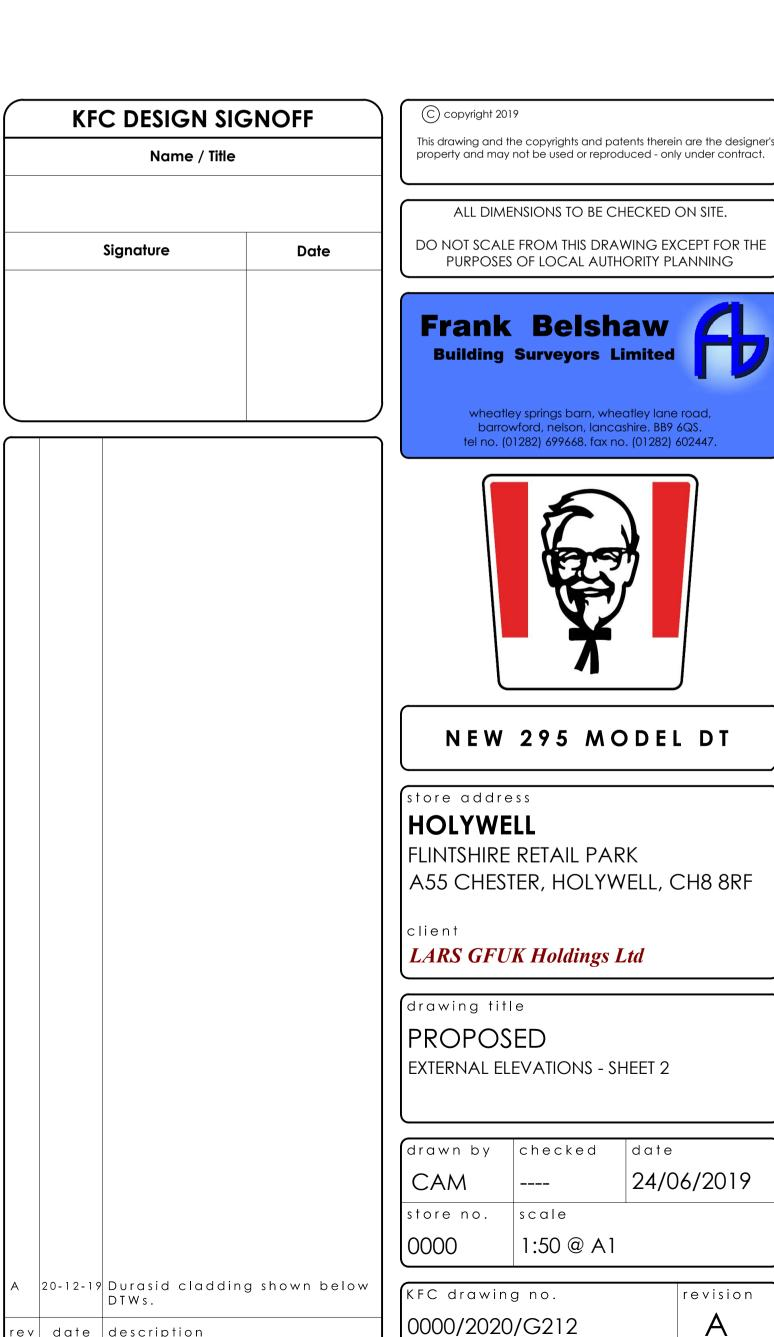
proposed side "pay window" elevation

scale - 1:50 @ A1 / 1:100 @ A3

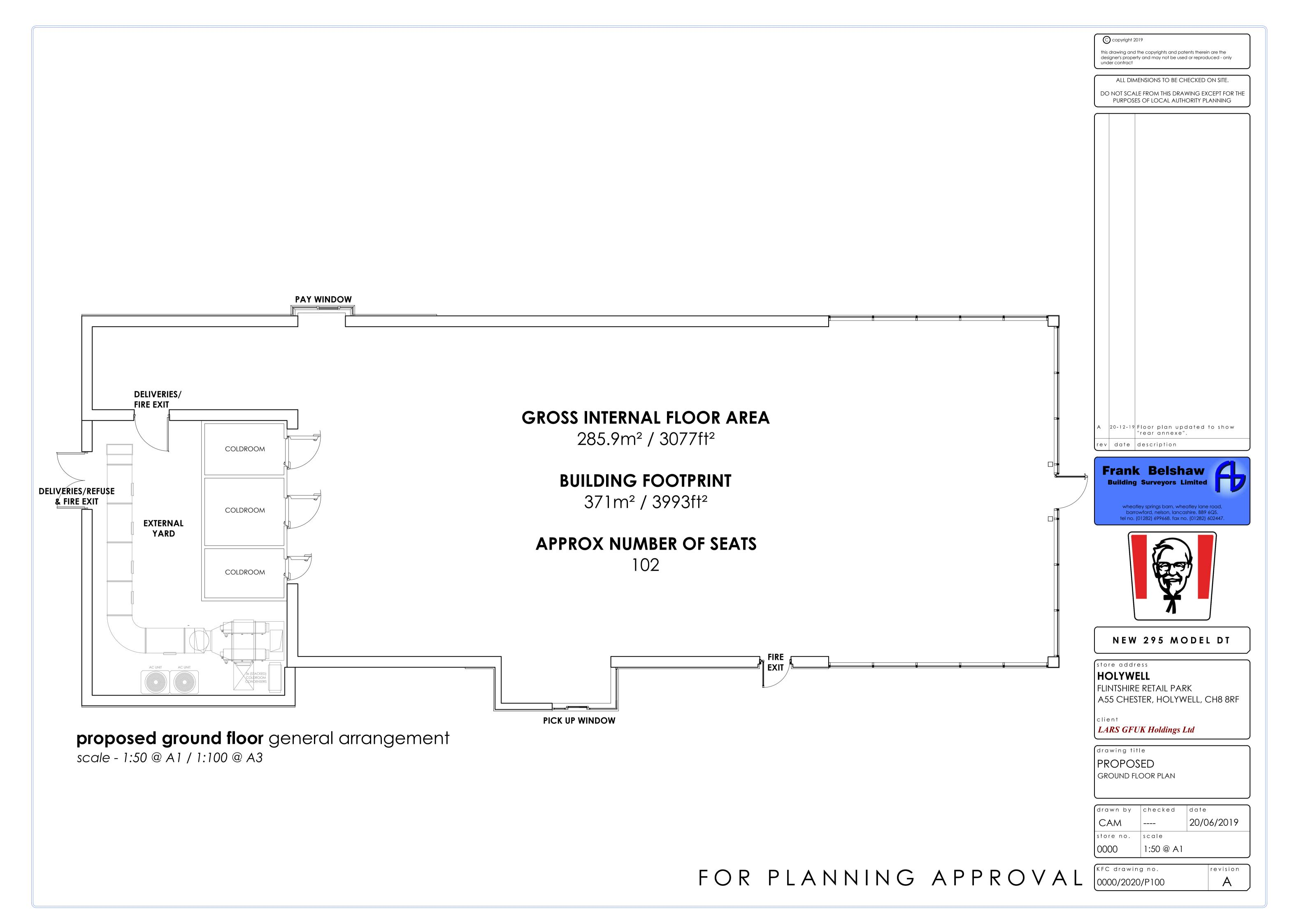



proposed front elevation

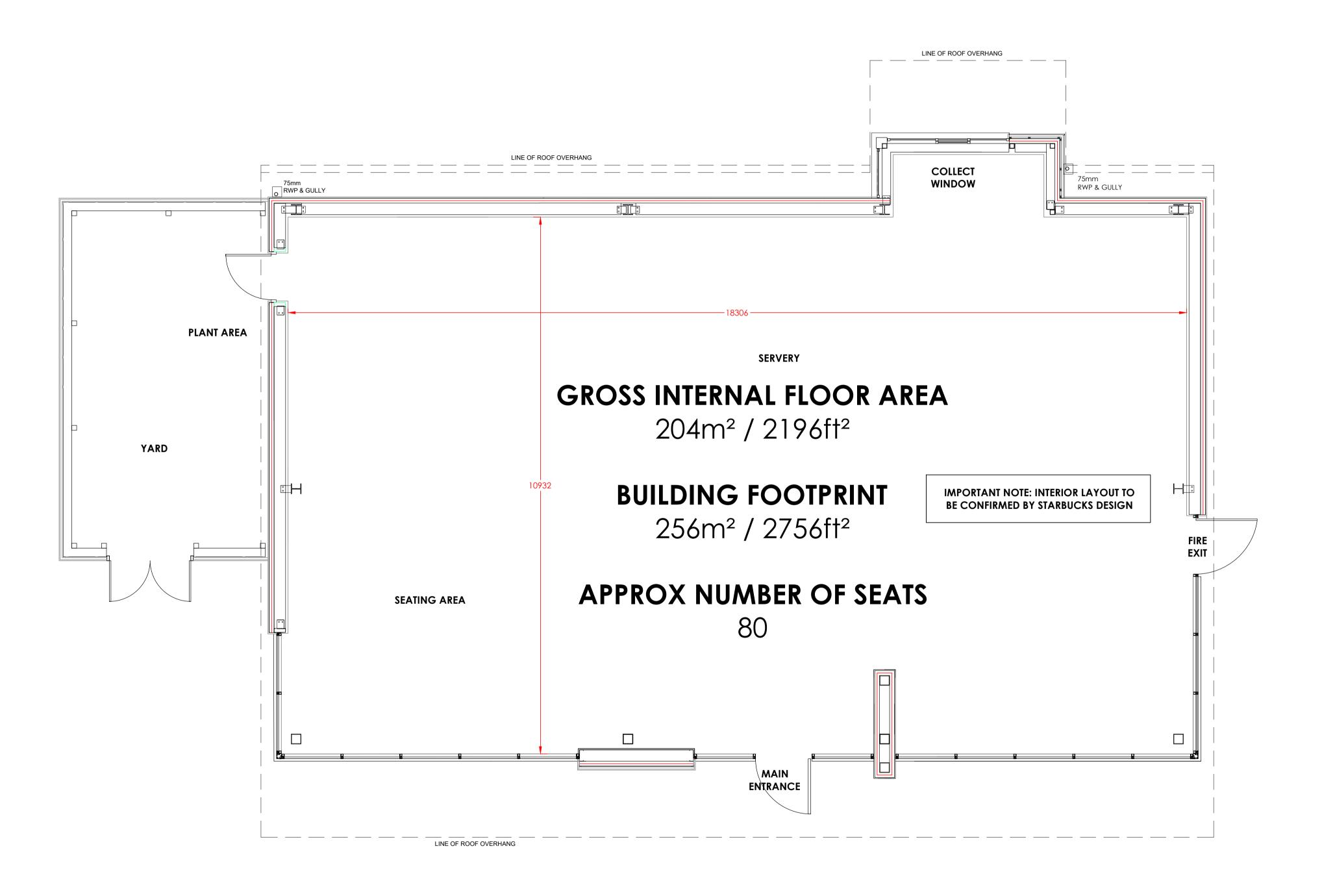
scale - 1:50 @ A1 / 1:100 @ A3



Α








proposed ground floor general arrangement

scale - 1:50 @ A1 / 1:100 @ A3

C copyright 2019

this drawing and the copyrights and patents therein are the designer's property and may not be used or reproduced - only

DO NOT SCALE FROM THIS DRAWING EXCEPT FOR THE PURPOSES OF LOCAL AUTHORITY PLANNING







NEW 204 MODEL DT

store address

HOLYWELL

FLINTSHIRE RETAIL PARK A55 CHESTER, HOLYWELL, CH8 8RF

LARS GFUK Holdings Ltd

drawing title PROPOSED GROUND FLOOR PLAN

checked

20/06/2019 PAY store no. 1:50 @ A1 0000

KFC drawing no. revision ____

FOR PLANNING APPROVAL 0000/2020/S100